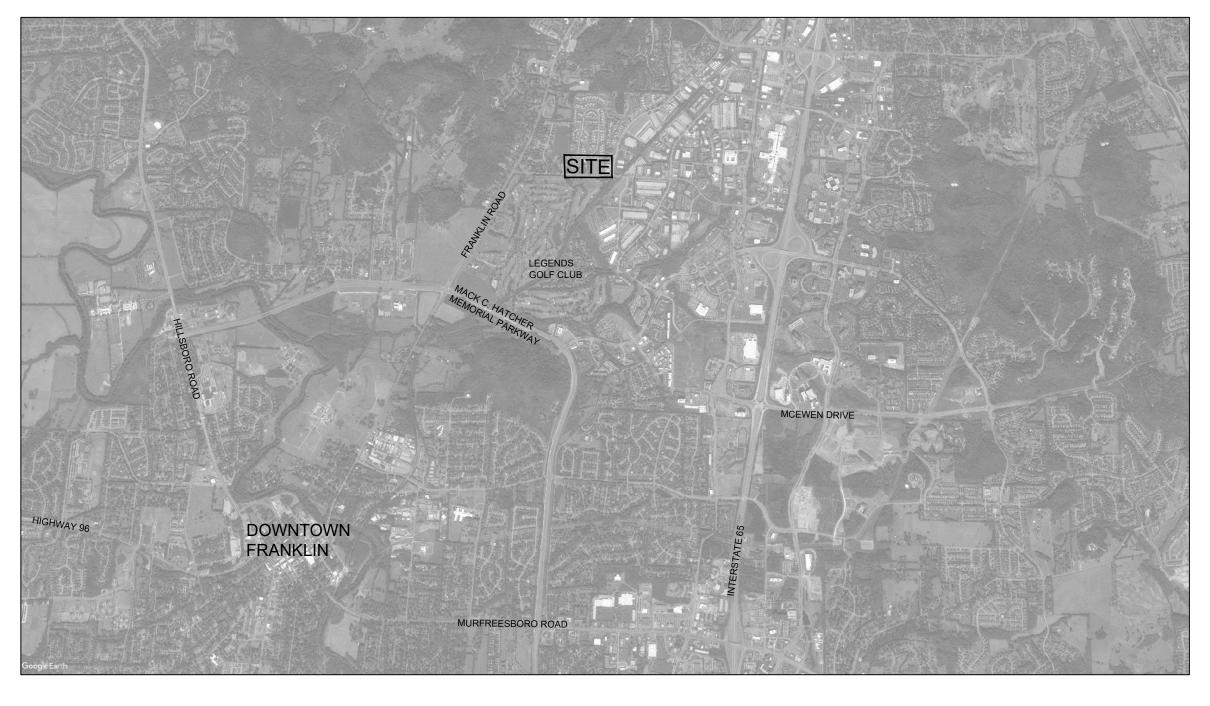
MALLORY STATION

PUD SUBDIVISION REZONING REQUEST

SD-R (14.31) (SPECIFIC DEVELOPMENT - RESIDENTIAL) FRANKLIN, WILLIAMSON COUNTY, TENNESSEE





APPLICANT & LANDSCAPE ARCHITECT:

GAMBLE DESIGN COLLABORATIVE **GREG GAMBLE** 324 LIBERTY PIKE SUITE 145 FRANKLIN, TN 37064 615-975-5765 greg.gamble@gdc-tn.com

ENGINEER:

KIMLEY-HORN & ASSOCIATES, INC 214 OCEANSIDE DRIVE NASHVILLE, TN 37024 PHONE: 615.564.2701

ARCHITECT:

906 STUDIOS 143 5TH AVE S FRANKLIN, TN 37064 PHONE: 615.988.9065

OWNERS:

BETTIE CAROL WHITE 114 BATTLE AVENUE FRANKLIN, TN 30764

MARTHA JEAN HOOD 6231 ROBERTS ROAD ARRINGTON, TN 37014

STATEMENT OF IMPACTS

WATER FACILITIES

WATER IS PROVIDED BY MALLORY VALLEY UTILITY DISTRICT VIA EXISTING 8" AND 12" WATER LINES THAT RUN IN SUNRISE CIRCLE AND MALLORY STATION ROAD, RESPECTIVELY. WATER AVAILABILITY REQUEST IS ONGOING WITH MALLORY VALLEY UTILITY DISTRICT. 89 UNITS * 350 GPD = 31,150 GPD

SEWER SERVICE WILL BE PROVIDED BY THE CITY OF FRANKLIN.

REPURIFIED (REUSE) WATER FACILITIES NOT AVAILABLE TO THIS SITE.

POLICE, FIRE, AND RECREATIONAL FACILITIES

NEAREST POLICE STATION: 3.5 MI (900 COLUMBIA AVE.) NEAREST FIRE STATION: 0.5 MI (STATION NO. 3, 298 MALLORY STATION ROAD) NEAREST RECREATIONAL FACILITY: 1.3 MI (ASPEN GROVE PARK, 3200 ASPEN **GROVE DRIVE)**

PROJECTED STUDENT POPULATION 89 x 0.64 = 57 STUDENTS

REFUSE STORAGE AND SANITATION COLLECTION FACILITIES
REFUSE COLLECTION FOR THE DEVELOPMENT SHALL BE PROVIDED BY COF

*NOTE: COMPREHENSIVE REVIEW OF THE ROADWAY, STORMWATER, AND UTILITY ELEMENTS BY THE CITY OF FRANKLIN WILL OCCUR AT THE SITE PLAN STAGE. PROJECT ENTITLEMENTS APPROVED WITH THIS DEVELOPMENT PLAN DO NOT CONSTITUTE APPROVAL OF THE ROADWAY, STORMWATER, AND UTILITY ELEMENTS SHOWN ON THE DEVELOPMENT PLAN. IF, UPON APPLICATION OF CITY OF FRANKLIN STREET, STORMWATER, AND UTILITY STANDARDS AT THE SITE PLAN STAGE, THE APPLICANT CANNOT ACHIEVE THE MAXIMUM APPROVED ENTITLEMENTS, THE APPLICANT SHALL BE CONFINED TO THE ENTITLEMENTS ACHIEVABLE FROM THE APPLICATION OF SAID STANDARDS.

SHEET INDEX

EXISTING CONDITIONS PLAN ENLARGED EXISTING CONDITIONS PLAN

MALLORY STATION PUD SUBDIVISION

SITE DATA

SUBDVISION/DEVELOPMENT:

MALLORY STATION PUD SUBDIVISION COF PROJECT NUMBER: TAX MAP & PARCELS: MAP 53 - PARCELS 99.00 **ADDRESS** 200 MALLORY STATION ROAD CITY: FRANKLIN COUNTY: WILLIAMSON STATE: **TENNESSEE** 8TH CIVIL DISTRICT:

SITE ACREAGE: 6.22 AC **EXISTING ZONING:** SD-R BCCO-3 CHARACTER OVERLAY: PROPOSED ZONING -SD-R (14.31) N/A OTHER APPLICABLE OVERLAYS:

APPLICABLE DEVELOPMENT STANDARDS: CONVENTIONAL

PROPOSED # OF UNITS: 89



PRE-APP SUBMITTAL: 05.27.2019 INITIAL SUBMITTAL: 07.08.2019 RESUBMITTAL: 08.01.2019 ONE STOP:







JACKSON LAKE SUBDIVISION

ZONE R-2

BCCO-3

500' SITE OFFSET

Revision Date

COF#XXXX

 Δ

Kimley »Horn

SD-R (17.68) BCCO-3

FRANKLIN

WILLIAMSON TENNESSEE

MALLORY STATION

053-09900 200 MALLORY STATION ROAD

VICINITY MAP

XXXX

CONVENTIONAL 6.22 AC 271,056 SF MARTHA JEAN HOOD

6231 ROBERTS ROAD

ARRINGTON, TN 37014 BETTIE CAROL WHITE 114 BATTLE AVENUE OWNER 2: ADDRESS: FRANKLIN, TN 37064

SITE LOCATION

SITE DATA CHART

PROJECT NAME: PROJECT #:

SUBDIVISION:

LOT NUMBER: ADDRESS:

CIVIL DISTRICT:

EXISTING ZONING: PROPOSED ZONING:

ACREAGE OF SITE:

OWNER 1:

ADDRESS:

CONTACT:

EXISTING CHARACTER AREA:

SQUARE FOOTAGE OF SITE:

OTHER APPLICABLE OVERLAYS:

APPLICABLE DEVELOPMENT STANDARD:

COUNTY

GAMBLE DESIGN COLLABORATIVE APPLICANT: 324 LIBERTY PIKE ADDRESS: SUITE 145

(615) 975-5765 greg@gdc-tn.com GREG GAMBLE

SURVEY NOTES

1. THE INFORMATION SHOWN ON THIS PLAN IS BASED UPON THE TENNESSEE STATE PLAN COORDINATE SYSTEM, AND NAD 83 2. BASE INFORMATION WAS OBTAINED VIA WILLIAMSON COUNTY

3. THE CONSULTANT HAS FOUND NO EVIDENCE OF THE MINERAL RIGHTS OF THIS PROPERTY BEING TRANSFERRED TO ANY PARRY OTHER THAN THE OWNER. 4. THIS PROJECT IS NOT LOCATED IN A FLOOD HAZARD AREA

ACCORDING TO FEDERAL EMERGENCY MANAGEMENT AGENCY FLOOD INSURANCE RATE MAP COMMUNITY NO. 47187C, PANEL NO. 204F, DATED SEPTEMBER 29, 2006, ZONE "X".

SITE LEGEND


---- EXISTING WATER LINE ----UGE---- EXISTING UNDERGROUND ELECTRIC -----**EXISTING GAS MAIN** EXISTING ELECTRIC LINE ----E----EXISTING UNDERGROUND -----TELEPHONE/FIBER OPTIC -Ò- _{FH} EXISTING FIRE HYDRANT EXISTING LIGHT POLE \Diamond

500' NEIGHBO	R LIST					
PARCEL NUMBER	PROPERTY ADDRESS	OWNER	OWNER STREET	OWNER CITY	OWNER STATE	OWN ZIP
05309912	SUNRISE CIR	HAURY & SMITH CONTRACTORS INC	7065 MOORES LN #300	BRENTWOOD	TN	37027
05309901	8050 SUNRISE CIR	WOODALL DAVID SR	8050 SUNRISE CIR	FRANKLIN	TN	37067
05309902	SUNRISE CIR	HAURY & SMITH CONST INC	7065 MOORES LN #300	BRENTWOOD	TN	37027
05309903	101 SUNRISE CIR	VILLIAGES OF MORNINGSIDE	2033 RICHARD JONES INC	NASHVILLE	TN	37215
05309904	105 SUNRISE CIR	MSD POOL 2 LLC	PO BOX 3075	MCKINNEY	TX	75070
05309905	6006 SUNRISE CIR	LITTLE STEVEN W	510 VERDE MEADOW DR	FRANKLIN	TN	37067
05309907	6025 SUNRISE CIR	TOMAN DAVID ETAL	5112 MEADOWLAKE RD	BRENTWOOD	TN	37027
05309908	8033 SUNRISE CIR	EUDAILEY CAROL I TR	8033 SUNRISE CIR	FRANKLIN	TN	37067
05309909	8017 SUNRISE CIR	BOYD ROBERT M	8017 SUNRISE CIR	FRANKLIN	TN	37067
05309911	8074 SUNRISE CIR	HUNLEY PATTI T	8074 SUNRISE CIR	FRANKLIN	TN	37067
05309900	200 MALLORY STATION RD	WHITE WILLIAM FRANK	6231 ROBERTS RD	ARRINGTON	TN	37014
05310201	MALLORY STATION RD	BURTON WILSON P JR	5800 HEARTHSTONE LN	BRENTWOOD	TN	37027-4312
05310300	170 MALLORY STATION RD	PAINTER REALTY VENTURES LP	1008 REDMOND CT	NASHVILLE	TN	37211
05310400	222 MALLORY STATION RD	CRP/AV VENTURE 3 COOL SPRINGS LLC	130 NEWPORT CENTER DR #220	NEWPORT BEACH	CA	92660
05310901	LEGENDS CLUB LN	VANDERBILT LEGENDS CLUB	1500 LEGENDS CLUB LN	FRANKLIN	TN	37069-0000
05310902	MALLORY STATION RD	CEMETERY PARRISH	MALLORY STATION RD	FRANKLIN	TN	37067
053F-A00502	1897 GEN GEO PATTON DR	CANTRELL MAYMEE MILLER	201 HILLWOOD DR	WAVERLY	TN	37185-2103
053F-A00503	1893 GEN GEO PATTON DR	CANTRELL MAYMEE MILLER	201 HILLWOOD DR	WAVERLY	TN	37185-2103
053F-A00504	1889 GEN GEO PATTON DR	CANTRELL MAYMEE MILLER FOUNDATION	201 HILLWOOD DR	WAVERLY	TN	37185
053F-A00505	1885 GEN GEO PATTON DR	LEE JOHN N ETAL	1885 GEN GEO PATTON DR	FRANKLIN	TN	37067

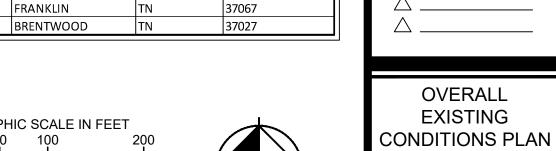
JACKSON LAKE HOME OWNERS ASSOC INC 278 FRANKLIN RD #140

053J-A00100

JACKSON LAKE DR







500' SITE OFFSET



MORNINGSIDE OF FRANKLIN ASSISTED LIVING FACILITY



SITE DATA CHART

PROJECT NAME: PROJECT #: SUBDIVISION:

ADDRESS: COUNTY

CIVIL DISTRICT: **EXISTING ZONING:**

PROPOSED ZONING: **EXISTING CHARACTER AREA:** OTHER APPLICABLE OVERLAYS: APPLICABLE DEVELOPMENT STANDARD: ACREAGE OF SITE: SQUARE FOOTAGE OF SITE:

OWNER 1 ADDRESS:

OWNER 2: ADDRESS:

APPLICANT: ADDRESS:

CONTACT:

MALLORY STATION

XXXX 053-09900

200 MALLORY STATION ROAD FRANKLIN WILLIAMSON TENNESSEE

SD-R (17.68)

DESIGN COLLABORATIV

DEVELOPMENT PLANNING AND

LANDSCAPE ARCHITECTURE

Kimley »Horn

BCCO-3 CONVENTIONAL 6.22 AC

271,056 SF MARTHA JEAN HOOD 6231 ROBERTS ROAD ARRINGTON, TN 37014

BETTIE CAROL WHITE 114 BATTLE AVENUE FRANKLIN, TN 37064

GAMBLE DESIGN COLLABORATIVE 324 LIBERTY PIKE SUITE 145

(615) 975-5765 greg@gdc-tn.com GREG GAMBLE

SURVEY NOTES

- 1. THE INFORMATION SHOWN ON THIS PLAN IS BASED UPON THE TENNESSEE STATE PLAN COORDINATE SYSTEM, AND NAD 83 2. BASE INFORMATION WAS OBTAINED VIA WILLIAMSON COUNTY
- THE CONSULTANT HAS FOUND NO EVIDENCE OF THE MINERAL RIGHTS OF THIS PROPERTY BEING TRANSFERRED TO ANY PARRY OTHER THAN THE OWNER.
- THIS PROJECT IS NOT LOCATED IN A FLOOD HAZARD AREA ACCORDING TO FEDERAL EMERGENCY MANAGEMENT AGENCY FLOOD INSURANCE RATE MAP COMMUNITY NO. 47187C, PANEL NO. 204F, DATED SEPTEMBER 29, 2006, ZONE "X".

SITE LEGEND

EXISTING WATER LINE ----————UGE——— EXISTING UNDERGROUND ELECTRIC -----EXISTING GAS MAIN ----E----EXISTING ELECTRIC LINE -----

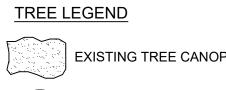
EXISTING UNDERGROUND TELEPHONE/FIBER OPTIC

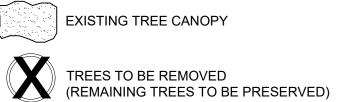
EXISTING FIRE HYDRANT EXISTING LIGHT POLE

ENLARGED EXISTING CONDITIONS PLAN

COF#XXXX

NOTE: NO AREA ON SITE EXCEEDS 14% SLOPE





EXISTING TREE CANOPY TOTAL SITE AREA: 271,056 SF (6.22 AC)

> EXISTING TREE CANOPY: 54,817 SF 54,817 SF / 271,056 SF = 20% OF SITE

SOIL KEY

ARA ARMOUR SILT LOAM

ARB2 ARMOUR SILT LOAM

HBB2 HAMPSHIRE SILT LOAM

CAA CAPTINA SILT LOAM, PHOSPHATIC

REQUIRED CANOPY PRESERVATION: 48% OF TOTAL CANOPY 54,817 SF * 48% = 26,312 SF

