RUCKER PARK PUD SUBDIVISION

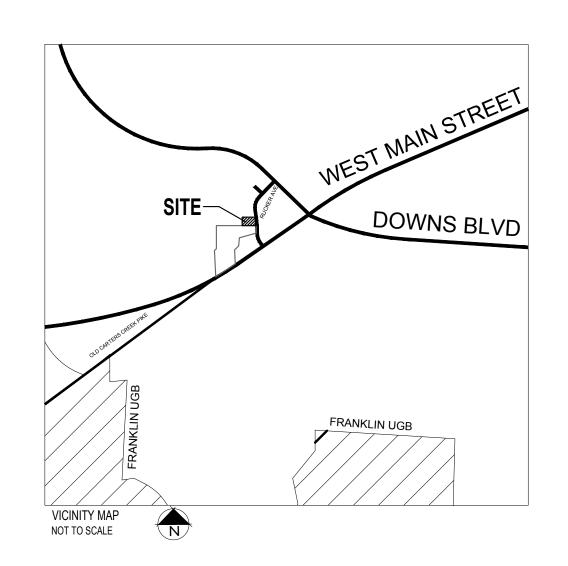
REZONING PLAN, REVISION 1

COF # 6226
MAP 78P, PARCEL 17.00
FRANKLIN, TENNESSEE
CIVIL DISTRICT 5

SHEET INDEX

C 0.0 COVER SHEET

C I.0 OVERALL EXISTING CONDITIONS PLAN
C I.I ENLARGED EXISTING CONDITIONS PLAN





LANDSCAPE ARCHITECT/PLANNER

GAMBLE DESIGN COLLABORATIVE
144 SOUTHEAST PARKWAY SUITE 200
FRANKLIN TN 37064
GREG GAMBLE, RLA (615) 975-5765
EMAIL ADDRESS: greggamble209@gmail.com



RUCKER PARK PUD SUBDIVISION

REZONING PLAN, REVISION 1

COF # 6226 FRANKLIN, TENNESSEE

SITE DATA:

PROJECT NAME:
PROJECT NUMBER:
SUBDIVISION:
LOT NUMBER:
ADDRESS:
CITY:
COUNTY:

COUNTY:
STATE:
CIVIL DISTRICT:
MAP, GROUP, PARCEL NUMBERS:
EXISTING ZONING:
PROPOSED ZONING:

OTHER APPLICABLE OVERLAYS
APPLICABLE DEVELOPMENT STANDARD:
TOTAL ACREAGE
TOTAL SQUARE FOOTAGE:
MINIMUM REQUIRED SETBACKS:
FRONT YARD:

CHARACTER AREA OVERLAY:

REAR YARD:
SIDE YARD:
OWNER / APPLICANT:
ADDRESS:
PHONE:
EMAIL:
CONTACT:
ENGINEER:
ADDRESS:

EMAIL:
CONTACT:

LANDSCAPE ARCHITECT :
ADDRESS:
PHONE:

EMAIL: CONTACT: RUCKER PARK PUD SUBDIVIISION 6226 RUCKER 13 & 14 117 RUCKER AVENUE FRANKLIN WILLIAMSON TENNESSEE 5TH CIVIL DISTRICT

MAP 78P, PARCEL 17.00

SD-R 8.17 (Existing PUD) and R3
SD-R 8.70

WEST HARPETH 2

NONE
CONVENTIONAL
3.66 + 48 in Parcel 17 = 4.14 ACRES

CONVENTIONAL 3.66 + .48 in Parcel 17 = 4.14 ACRES 179,970 SF

20'
5'
MIN 5'
12' BETWEEN STRUCTURES

RBF INVESTMENTS, LLC
144 SOUTHEAST PARKWAY, SUITE 230
FRANKLIN, TN 37064
(615) 567-4420
mail@johnfranks.org
JOHN FRANKS
STEVE CLIFTON, P.E.
144 S.E. PARKWAY, SUITE 255, FRANKLIN, TN 37064

(615) 207-9339
stevec@cliftonandkingllc.com
STEVE CLIFTON, P.E.

GAMBLE DESIGN COLLABORATIVE
144 S.E. PARKWAY, SUITE 200, FRANKLIN, TN 37064

NE: (615) 975-5765 (615) 790-1350 :: greg.gamble@gdc-tn.com TACT: GREG GAMBLE



PROPERTY OWNERS WITHIN 500'

1101 DOWNS BLVD#262 Franklin TN 37064 078PH 0010002305078F 262 1101 DOWNS BLVD#262 Franklin TN 37064 078l K 00100C03705078l 128 1101 DOWNS BLV D #128 Franklin TN 37064 078PH 00100002205078F 263 1101 DOWNS BLVD #263 WALDKIRCH FAMILY LP 1414 PRIMROSE LN Franklin TN 37064 078I K 00100C03805078I 129 1101 DOWNS BLV D #129 JOHNSON SCOTT B 1267 WHEATLEY FOREST DR Franklin TN 37064 078PH 00100002105078F 264 1101 DOWNS BLVD #264 STANSELL AMY MICHELLE 1101 DOWNS BLV D #148 Franklin TN 37064 078PH 00100002005078F 265 1101 DOWNS BLVD #265 MCELROY KATHLEEN L 404 ELLINGTON DR Franklin TN 37064 078PH 00100001905078F 266 1101 DOWNS BLVD #266 1101 DOWNS BLV D #149 Franklin TN 37064 078P E 00100C03605078I 149 1101 DOWNS BLV D #149 RAINES MARK A Franklin TN 37064 078P E 00100C03705078I 150 1101 DOWNS BLV D #150 HALEBRENDA FRANKS Franklin TN 37064 078PH 00100001805078F 267 1101 DOWNS BLVD #267 REY NOLDS RANDY Franklin TN 37064 078P E 00100C03905078I 152 1101 DOWNS BLV D #152 Franklin TN 37064 078PH 00100001605078F 269 1101 DOWNS BLVD #269 HALE GARY W GOLDBACHER ROBERT W 5140 VENICE AVE **BREWER ANN** 1101 DOWNS BLV D #170 Franklin TN 37064 078P E 00100C05705078I 170 1101 DOWNS BLV D #170 DICAMBIO MATTHEW 1101 DOWNS BLVD #270 Franklin TN 37064 078PH 00100C01505078F 270 1101 DOWNS BLVD #270 1101 DOWNS BLVD #272 Franklin TN 37064 078PH 00100 C01305078F 272 1101 DOWNS BLVD #272 CAMPBELL GARY 106 VICTORIA CT Franklin TN 37064 078P E00100C05905078I 172 1101 DOWNS BLVD #172 COCHNEUER DIXIELE MCLAURIN LADY BRIANNA 1101 DOWNS BLV D #173 Franklin TN 37064 078P E 00100C06005078I 173 1101 DOWNS BLV D #173 1101 DOWNS BLVD #274 Franklin TN 37064 078PH 0010000205078F 274 1101 DOWNS BLVD #274 SANDERS TOMMY C Franklin TN 37064 078P E 00100C06205078I 175 1101 DOWNS BLV D #175 RY ON PRESTON 1101 DOWNS BLVD#275 Franklin TN 37064 078PH 00100000305078F 275 1101 DOWNS BLVD#275 1101 DOWNS BLVD #276 Franklin TN 37064 078PH 00100000405078F 276 1101 DOWNS BLVD #276 Franklin TN 37064 078P D 00100 0016050781 180 1101 DOWNS BLV D #180 LIU SU CHENG 1101 DOWNS BLVD #277 Franklin TN 37064 078PH 00100 00505078F 277 1101 DOWNS BLVD #277 DIEBOLD JENNIFER T 1101 DOWNS BLV D #181 Franklin TN 37064 078P D 00100 C01705078I 181 1101 DOWNS BLV D #181 1101 DOWNS BLVD#278 Franklin TN 37064 078PH 00100000605078F 278 1101 DOWNS BLVD#278 1101 DOWNS BLVD #279 Franklin TN 37064 078PH 00100000705078F 279 1101 DOWNS BLVD #279 TRAYLOR STEVE Franklin TN 37064 078P D 00100 C01905078I 183 1101 DOWNS BLV D #183 Franklin TN 37064 078PH 00100000805078F 280 1101 DOWNS BLVD #280 TRAYLOR STEPHEN I Franklin TN 37064 078P D 00100 002005078 184 1101 DOWNS BLV D #184 BEDWELL RANDALL J Franklin TN 37064 078P D 00100C02405078I 188 1101 DOWNS BLV D #188 ALBRITTON BRY AN H Franklin TN 37064 078PH 00100001005078F 282 1101 DOWNS BLVD #282 BENAVIDES JULIEA Franklin TN 37064 078P D 00100 C02505078I 189 1101 DOWNS BLV D #189 1101 DOWNS BLVD#283 Franklin TN 37064 078PH 00100C01105078F 283 1101 DOWNS BLVD#283 1101 DOWNS BLVD #284 Franklin TN 37064 078PH 00100001205078F 284 1101 DOWNS BLVD #284 1101 DOWNS BLV D #191 Franklin TN 37064 078P D 00100 C027050781 191 1101 DOWNS BLV D #191 HANLON ANDREA M HISSOOK JANET LORRAINE 1101 DOWNS BLVD #285 Franklin TN 37064 078PI 00100C01805078P 285 1101 DOWNS BLVD #285 Franklin TN 37064 078P D 00100C02805078I 192 1101 DOWNS BLV D #192 BENNETT JIMMIE D JR 1101 DOWNS BLVD#287 Franklin TN 37064 078PI 00100C02005078P 287 1101 DOWNS BLVD#287 HALE BRENDA FRANKS Franklin TN 37064 078P D 00100C03005078F 194 1101 DOWNS BLV D #194 BOIL IN ALICE F 1101 DOWNS BLVD#288 Franklin TN 37064 078PI 00100C02105078P 288 1101 DOWNS BLVD#288 734 WILLOW SPRINGS BLVD Franklin TN 37064 078P D 00100003105078F 195 1101 DOWNS BLVD #195 RUNNELS JAMES F HARDMAN LAURIE D 1101 DOWNS BLVD #290 Franklin TN 37064 078PL00100C02305078P 290 1101 DOWNS BLVD #290 PALIOTTA CATHY 1101 DOWNS BLV D #197 Franklin TN 37064 078P D 00100 C03305078F 197 1101 DOWNS BLV D #197 1101 DOWNS BLVD#291 Franklin TN 37064 078PI 00100002405078P 291 1101 DOWNS BLVD#291 OGORODNIK ANDRIY S 1423 WILLOWBROOKE CIR Franklin TN 37064 078PI 00100C02505078P 292 1101 DOWNS BLVD #292 SODERQUIST CARL Franklin TN 37064 078P D 00100 003505078F 199 1101 DOWNS BLV D #199 1101 DOWNS BLVD #293 Franklin TN 37064 078PL00100002605078P 293 1101 DOWNS BLVD #293 1101 DOWNS BLV D #200 Franklin TN 37064 078P D 00100C03605078F 200 1101 DOWNS BLV D #200 BRYAN EMILY C 1101 DOWNS BLVD#301 Franklin TN 37064 078PI 00100C00205078P 301 1101 DOWNS BLVD#301 5804 INMAN PARK CIR #160 Franklin TN 37064 078P D 00100C03805078F 202 1101 DOWNS BLV D #202 Property Owner 1101 DOWNS BLVD#302 Franklin TN 37064 078PI 00100C00305078P 302 1101 DOWNS BLVD#302 MAZZELLA JEFFREY I Franklin TN 37064 078P D 00100C03905078F 203 1101 DOWNS BLV D #203 ROBERTS JEFFERY S 1101 DOWNS BLVD #303 Franklin TN 37064 078PI 00100C00405078P 303 1101 DOWNS BLVD #303 GRIFFITH JONATHAN L 1101 DOWNS BLVD#304 Franklin TN 37064 078PI 00100C00505078P 304 1101 DOWNS BLVD#304 ROBINSON CHRISTOPHER I 1101 DOWNS BLV D #205 Franklin TN 37064 078P D 00100 C04105078F 205 1101 DOWNS BLV D #205 136 GENERALS RETREAT PLA Franklin TN 37064 078PI 00100C00705078P 306 1101 DOWNS BLVD #306 MULLINS W MICHA EL Franklin TN 37064 078P D 00100C04305078F 207 1101 DOWNS BLV D #207 1101 DOWNS BLVD#307 Franklin TN 37064 078PI 00100C00805078P 307 1101 DOWNS BLVD#307 SMITH MILDRED L 1101 DOWNS BLV D #208 Franklin TN 37064 078P D 00100C00105078F 208 1101 DOWNS BLV D #208 1101 DOWNS BLVD#309 Franklin TN 37064 078PI 00100C01005078P 309 1101 DOWNS BLVD#309 CARLISLE LORI C 1101 DOWNS BLV D #210 Franklin TN 37064 078P D 00100 000305078F 210 1101 DOWNS BLV D #210 NESTERUK SERGEY 1101 DOWNS BLV D #211 Franklin TN 37064 078P D 00100 000405078F 211 1101 DOWNS BLV D #211 Franklin TN 37064 078PI 00100001205078P 311 1101 DOWNS BLVD #311 MAX MICAH ERIC Franklin TN 37064 078PI 00100 001305078P 312 1101 DOWNS BLVD #312 GOODWIN WILLIAM DII Franklin TN 37064 078P D 00100 00605078F 213 1101 DOWNS BLV D #213 MARCUS GARY D Franklin TN 37064 078P D 00100 000705078F 214 1101 DOWNS BLV D #214 1101 DOWNS BLVD#314 Franklin TN 37064 078PI 00100C01505078P 314 1101 DOWNS BLVD#314 FIGUEROA DA GOBERTO Franklin TN 37064 078P D 00100 C00805078F 215 1101 DOWNS BLV D #215 Franklin TN 37064 078PI 00100001605078P 315 1101 DOWNS BLVD #315 WHITE RICHARD D Franklin TN 37064 078P D 00100C00905078F 216 1101 DOWNS BLV D #216 1101 DOWNS BLVD#316 Franklin TN 37064 078PI 00100C01705078P 316 1101 DOWNS BLVD#316 WOODALL MIKE Franklin TN 37064 078P D 00100001005078F 217 1101 DOWNS BLV D #217 1101 DOWNS BLV D #218 Franklin TN 37064 078P D 00100 C01105078F 218 1101 DOWNS BLV D #218 LEVINS CATHERINE METZ KILEY M 1101 DOWNS BLV D #219 Franklin TN 37064 078P D 00100 C01205078F 219 1101 DOWNS BLV D #219 HARDY BRANDON T 1101 DOWNS BLV D #220 Franklin TN 37064 078P D 00100 001305078F 220 1101 DOWNS BLV D #220 TACOGUELOY DA C 4128 BALDWN A RBOR Franklin TN 37064 078P D 00100 C01405078F 221 1101 DOWNS BLV D #221 **DEW VICTORIA** Franklin TN 37064 DIRUBE JOSE E 1101 DOWNS BLV D #223 Franklin TN 37064 078P F 00100C02405078F 223 1101 DOWNS BLV D #223 COTTON JOSHUA B 1101 DOWNS BLV D #224 Franklin TN 37064 078P F 00100C02505078F 224 1101 DOWNS BLV D #224 WORTHY CAROLYN B 1636 W MAIN ST Franklin TN 37064 BOYD BRETT W LAWRENCE BONTA ANN 1640 W MAIN ST Franklin TN 37064 WATKINS BARRY D Franklin TN 37064 078P F 00100C02705078F 226 1101 DOWNS BLV D #226 Franklin TN 37064 GREEN RANDAL K 1676 GEORGETOWN WAY Franklin TN 37064 078P F 00100C02805078F 227 1101 DOWNS BLV D #227 VULCAN LANDS INC Franklin TN 37064 MURRAY MARK 1101 DOWNS BLV D #229 Franklin TN 37064 078P F 00100C03005078F 229 1101 DOWNS BLV D #229 COOK SCOTT A BENTLEY GEORGER Franklin TN 37064 1705 W MAIN ST DOWNS MICHAEL JUSTIN 1101 DOWNS BLV D #230 Franklin TN 37064 078P F 00100C03105078F 230 1101 DOWNS BLV D #230 RODGERS MAGGIE LE 101 RUCKER AVE Franklin TN 37064 Franklin TN 37064 078P F 00100C03305078F 232 1101 DOWNS BLV D #232

PROPERTY DESCRIPTION

Franklin TN 37064 078P F 00100C03505078F 234 1101 DOWNS BLV D #234

Franklin TN 37064 078P F 00100C03605078F 235 1101 DOWNS BLV D #235

Franklin TN 37064 078P F 00100C00105078F 239 1101 DOWNS BLV D #239

Franklin TN 37064 078P F 00100C00705078F 245 1101 DOWNS BLV D #245

Franklin TN 37064 078P F 00100C00905078F 247 1101 DOWNS BLV D #247

Franklin TN 37064 078P F 00100C01705078F 255 1101 DOWNS BLV D #255

1101 DOWNS BLV D #236 Franklin TN 37064 078P F 00100C03705078F 236 1101 DOWNS BLV D #236

1101 DOWNS BLV D #237 Franklin TN 37064 078P F 00100C03805078F 237 1101 DOWNS BLV D #237

1101 DOWNS BLV D #242 Franklin TN 37064 078P F 00100C00405078F 242 1101 DOWNS BLV D #242

1101 DOWNS BLV D #243 Franklin TN 37064 078P F 00100C00505078F 243 1101 DOWNS BLV D #243

1101 DOWNS BLV D #250 Franklin TN 37064 078P F 00100C01205078F 250 1101 DOWNS BLV D #250

1946 LODGEPOLE DR Franklin TN 37064 078P F 00100C01405078F 252 1101 DOWNS BLV D #252

1101 DOWNS BLV D #253 Franklin TN 37064 078P F 00100C01505078F 253 1101 DOWNS BLV D #253

1101 DOWNS BLV D #256 Franklin TN 37064 078P F 00100C01805078F 256 1101 DOWNS BLV D #256

832 W BENJAMIN CT Franklin TN 37064 078P F 00100C02105078F 259 1101 DOWNS BLV D #259

1101 DOWNS BLV D #260 Franklin TN 37064 078P F 00100C02205078F 260 1101 DOWNS BLV D #260

1101 DOWNS BLV D #238 Franklin TN 37064 078P F 00100C03905078F 238 1101 DOWNS BLV D #238

PO BOX 3367

438 BEAUCHAMP CIR

Said parcel being lots 13 & 14 of Bob Rucker Lot Addition Subdivision as of record in Plat Book 1 Page 71 Registers Office Williamson County, Tennessee. Bounded on the east by Rucker Avenue (50' ROW), on the south by Rucker Park P.U.D. Subdivision, Replatting of Lot 12 of Rucker Subdivision as of record in Plat Book P61 Page 81 R.O.W.C.T., on the west by Hardison Hills Subdivision, Section 3 as of record

MUNGUIA LUCIANO

SWIFT SHELA A

VULCAN LANDS INC

CARTER DEV LLC

NOLAND Z TERESA

WALLER GLENDA

OAKLEY NELLIEP

BIGGERS JAMES E

SCRUGGS WILLIAM

SAILS JOSEPHNE

MCCLAIN TODD A

BROWN OSIE LEE

ROAN TROY

GENTRY FRED HOWARD 125 RUCKER AVE

JOHNSON MARY SUELE 134 RUCKER AVE

HABITAT FOR HUMANITY OF HARRIS PATTON CT

1708 W MAIN ST

PATTON VELMA ETAL 107 OLD CARTERS CREEK PK Franklin TN 37064

DOWNS BLVD

113 RUCKER AVE

123 RUCKER AVE

127 RUCKER AVE

131 RUCKER AVE

118 RUCKER AVE

124 RUCKER AVE

126 RUCKER AVE

130 RUCKER AVE

128 RUCKER AVE

138 RUCKER AVE

140 RUCKER AVE

HOWARD DONY ALL ROCQUA 201 HARRIS PATTON CT Franklin TN 37064

BRITTON REGINA GAIL 205 HARRIS PATTON CT Franklin TN 37064

133 RUCKER AVE

Franklin TN 37064 Franklin TN 37064

Franklin TN 37064

Franklin TN 37064

Franklin TN 37064

Franklin TN 37064

Franklin TN 37064

Franklin TN 37064

Franklin TN 37064

Franklin TN 37064

Franklin TN 37064

Franklin TN 37064

Franklin TN 37064

Franklin TN 37064

Franklin TN 37064

Franklin TN 37064

Franklin TN 37064

Franklin TN 37064

Franklin TN 37064

Franklin TN 37064

Subdivision, and being more particularly described as follows: Beginning at the southeast corner at an existing iron rod on the west margin of Rucker Avenue,

Thence with the following calls,

N 800 57 '50" W a distance of 196.12' to a metal fence post next to a wooden fence post; Thence, following remnants of a metal fence N 060 36'27" W a distance of 103.41' to a metal

Thence, S 090 30'58" W a distance of 100.00' to the Point of Beginning Containing 21,006 square

GDC Job No. 16013 JULY 30, 2016

GAMBLE DESIGN COLLABORATIVE

8.26.16 - REVISED PER DRT REVIEW COMMENTS, REVIEW I DATED 8.23.16

144 SOUTHEAST PARKWAY

FRANKLIN, TENNESSEE 37064

GREG GAMBLE

GAMBLE

DESIGN COLLABORATIVE

DEVELOPMENT PLANNING AND

LANDSCAPE ARCHITECTURE

SHEET

COF # 6226

Parcel of land lying in the 9th Civil District of City of Franklin, Williamson County, Tennessee

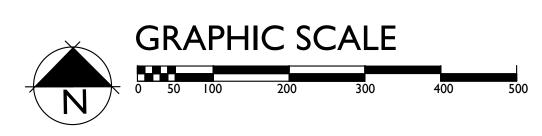
in Plat Book P39 Page 141 R.O.W.C.T. on the north by lot 15 of said Bob Rucker Lot Addition

said corner being approximately 317+/--feet from the northerly margin of Carters Creek Pike;

Thence, with remnants of a second metal fence S 81 0 04' 15" E a distance of 224.84' to an iron


said corner lying on the westerly margin of Rucker Avenue;

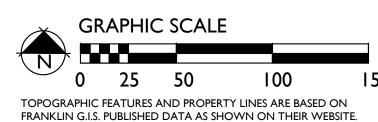
feet, or 0.482 acres more or less.



PARCEL LINES AND TOPOGRAPHIC INFORMATION SHOWN HERE IS FROM THE C.O.F. - G.I.S. DEPT

OVERALL EXISTING CONDITIONS PLAN





STATEMENT OF IMPACTS

VELENA STREET IS ALREADY CONSTRUCTED AS A PRIVATE STREET CONNECTING WEST MAIN STREET TO RUCKER AVENUE. NO AADITIONAL IMPROVEMENTS ARE PROPOSED OTHER THAT THE ADDITION OF 15 PARKING SPACES. AVERAGE DAILY TRIPS WILL INCREASE FROM 160 UNDER THE EXISTING APPROVED PUD TO 192 UNDER THE PROPOSED CONDITIONS.

WATER WILL BE PROVIDED BY CITY OF FRANKLIN VIA AN EXISTING 8" PIPE RUNNING THROUGH THE DEVELOPMENT. THIS LINE WAS BUILT IN CONJUNCTION WITH THE EXISTING PUD LINKING EXISTING WATER LINES IN WEST MAIN STREET AND RUCKER AVENUE.

SEWER WILL BE PROVIDED BY CITY OF FRANKLIN VIA AN EXISTING 8" PIPE RUNNING WITHIN THE PAVEMENT OF VELENA STREET. THE PROPOSED DEVELOPMENT WILL PLACE AN ADDITIONAL 6 SFUE ON THE SEWER THAT WAS BUILT TO SERVE THE EXISTING APPROVED

RECLAIMED WATER
RECLAIMED WATER IS NOT KNOWN TO BE PRESENT AT THIS SITE, EXTENSIONS ARE NOT

DRAINAGE FACILITIES
POST DEVELOPMENT PEAK FLOWS WILL BE LESS THAN PRE DEVELOPMENT PEAK FLOWS AND THE OUTFALL LOCATION WILL NOT CHANGE. THE DEVELOPMENT WILL INCREASE IMPERVIOUS AREA FROM 0.26 AC TO 0.41 AC.

 $\frac{\text{POLICE/FIRE}}{\text{2.1 MILES FROM THE POLICE DEPARTMENT AND 1.75 MILES FROM THE FIRE DEPARTMENT}}$

RECREATION/SCHOOLS
WHILE NUMBER OF STRUCTURES WILL INCREASE BY SIX, THIS DEVELOPMENT WILL HAVE NO ADVERSE EFFECT ON SURROUNDING SCHOOLS AND RECREATIONAL FACILITIES.

REFUSE COLLECTION
REFUSE COLLECTION SERVICE WILL BE PROVIDED BY THE CITY OF FRANKLIN SOLID WASTE USING THE EXISTING DUMPSTER LOCATION FOR THE NEW RESIDENCES.

THERE IS AN HOA IN PLACE THAT IS RESPONSIBLE FOR THE MAINTENANCE OF COMMON

 $\frac{\text{MINERAL RIGHTS}}{\text{NO THIRD PARTY MINERAL RIGHTS ARE ASSOCIATED WITH THIS PROPERTY}.$

GENERAL NOTES

I. THERE ARE NO SLOPES GREATER THAN 14% ON THE SITE 2. THERE IS NO FLOOD PLAIN ON THE SITE.

EXISTING STRUCTURES EXISTING NATURAL FEATURES HISTORIC PROPERTIES MINERAL RIGHTS STORMWATER NARRATIVE SEE SHEET 3.0 GRADING AND DRAINAGE DATA SEE SHEET C3.0 CHART AND DRAINAGE BASINS

THERE ARE NO HISTORIC PROPERTIES OR FEATURES LOCATED ON THE SITE TREE CANOPY IS SHOWN, THERE ARE NO ROCK OUTCROPPINGS OR KARST TOPOGRAPHY THERE ARE NO WATERCOURSES, CHANNELS, WETLANDS OR OTHER WATER BODIES PRESENT THERE ARE NO HISTORIC PROPERTIES WITHIN 500' OF THE SITE PLANNED UNIT DEVELOPMENTS HARDISON HILLS IS LOCATED WEST OF THE PROPERTY AS SHOWN EXISTING EASEMENTS ARE SHOWN THERE ARE NO THIRD PARTY MINERAL RIGHTS ON THE SUBJECT PROPERTY

EXISTING SOILS

StC2—STIVERSVILLE SILT LOAM, 5 TO 12 PERCENT SLOPES, ERODED

SITE DATA: PROJECT NAME: RUCKER PARK PUD SUBDIVISION, REZONING PLAN, REVISION I PROJECT NUMBER: SUBDIVISION: RUCKER LOT NUMBER: 13 & 14 ADDRESS: 117 RUCKER AVENUE FRANKLIN COUNTY: WILLIAMSON TENNESSEE CIVIL DISTRICT: 5TH CIVIL DISTRICT

MAP, GROUP, PARCEL NUMBERS: MAP 78P, PARCEL 17.00 **EXISTING ZONING:** SD-R 8.17 (Existing PUD) AND R3 PROPOSED ZONING: SD-R(8.70) CHARACTER AREA OVERLAY: WEST HARPETH 2 OTHER APPLICABLE OVERLAYS NONE APPLICABLE DEVELOPMENT STANDARD: CONVENTIONAL TOTAL ACREAGE 3.66 + .48 in Parcel 17 = 4.14 ACRES TOTAL SQUARE FOOTAGE:

MINIMUM REQUIRED SETBACKS: FRONT YARD: SIDE YARD:

ADDRESS:

12' BETWEEN STRUCTURES OWNER / APPLICANT: RBF INVESTMENTS, LLC

FRANKLIN, TN 37064 PHONE: (615) 567-4420 mail@johnfranks.org CONTACT: JOHN FRANKS

ENGINEER: **STEVE CLIFTON, P.E.** ADDRESS: 144 S.E.PARKWAY, SUITE 255, FRANKLIN, TN 37064 (615) 207-9339

144 SOUTHEAST PARKWAY, SUITE 230

stevec@cliftonandkingllc.com STEVE CLIFTON, P.E. CONTACT:

LANDSCAPE ARCHITECT GAMBLE DESIGN COLLABORATIVE ADDRESS: 144 S.E. PARKWAY, SUITE 200, FRANKLIN, TN 37064 PHONE: (615) 975-5765

FAX: (615) 790-1350 greg.gamble@gdc-tn.com GREG GAMBLE CONTACT:

EXISTING TREE CANOPY OF AREA TO BE ADDED

BASED ON SITE VISIT AND AS SHOWN IN AERIAL PHOTOGRAPH THERE ARE EIGHT TREES ON OR ADJOINING THE SITE, ONE OF WHICH WOULD BE CLASSIFIED AS A SPECIMEN TREE. AS PROPOSED THIS TREE AND ONE OTHER WILL HAVE TO BE REMOVED. TREE CANOPY DATA

TOTAL SITE AREA = 21,006 SF

EXISTING TREE CANOPY: 3,661 SF 3,661 SF/21,006 SF = .174 (17.4%) OF TOTAL SITE

REQUIRED CANOPY PRESERVATION = 26% OF TOTAL CANOPY 3,661 SF * 26% = 952 SF

TREE TO BE REMOVED ONE HACKBERRY @ 30"

PROPERTY DESCRIPTION Parcel of land lying in the 9th Civil District of City of Franklin, Williamson County, Tennessee. Said parcel being lots 13 & 14 of Bob Rucker Lot Addition Subdivision as of record in Plat Book 1 Page 71 Registers Office Williamson County, Tennessee. Bounded on the east by Rucker Avenue (50' ROW), on the south by Rucker Park P.U.D. Subdivision, Replatting of Lot 12 of Rucker Subdivision as of record in Plat Book P61 Page 81 R.O.W.C.T., on the west by Hardison Hills Subdivision, Section 3 as of record in Plat Book P39 Page 141 R.O.W.C.T. on the north by lot 15 of said Bob Rucker Lot Addition Subdivision, and being more particularly described as follows:

Beginning at the southeast corner at an existing iron rod on the west margin of Rucker Avenue, said corner being approximately 317+/--feet from the northerly margin of Carters Creek Pike;

N 800 57 '50" W a distance of 196.12' to a metal fence post next to a wooden fence post; Thence, following remnants of a metal fence N 060 36'27" W a distance of 103.41' to a metal fence Thence, with remnants of a second metal fence S 81 0 04' 1 5" E a distance of 224.84' to an iron rod

said corner lying on the westerly margin of Rucker Avenue; Thence, S 090 30'58" W a distance of 100.00' to the Point of Beginning Containing 21,006 square feet, or 0.482 acres more or less.

SCHEDULE OF RESIDENTIAL UNITS

RUCKER PARK PUD SUBDIVISION 179,970 SF 3.66 ACRES 30 UNITS 8.2 DU/ACRE ADDITIONAL PROPERTY - PARCEL 17 21,006 SF .48 ACRES 6 ADDITIONAL UNITS RUCKER PARK PUD - REVISION I 200,976 SF 4.14 ACRES 36 UNITS 8.7 DU/ACRE

> GDC Job No. 16013 JULY 30, 2016

GAMBLE DESIGN COLLABORATIVE 144 SOUTHEAST PARKWAY FRANKLIN, TENNESSEE 37064

GREG GAMBLE greggamble209@gmail.com 615.975.5765

rev. date

8.26.16 - REVISED PER DRT REVIEW COMMENTS, REVIEW | DATED 8.23.16

SHEET

COF # 6226

ENLARGED EXISTING CONDITIONS

DESIGN COLLABORATIVE

DEVELOPMENT PLANNING AND

LANDSCAPE ARCHITECTURE