REZONING REQUEST FOR NICHOL MILL LOFTS

OWNERS

ALLAN & CANDACE REVELETTE 5209 COLFAX COURT, BRENTWOOD TN37027

ATHENA COOL SPRINGS HOSPITALITY, LLC SUNIL PATEL 2521 ELM HILL PIKE, NASHVILLE, TN 37214

NICHOL MILL TRUST 121 FIRST AVE S, SUITE 200, FRANKLIN TN 37064

DEVELOPER

MEEKS + PARTNERS

16000 MEMORIAL DRIVE, SUITE 100

HOUSTON, TEXAS 77079

CONTACT: DON MEEKS

EMAIL: dmeeks@meekspartners.com

LANDSCAPE ARCHITECT / PLANNER JOB NO. 14007

GAMBLE DESIGN COLLABORATIVE, LLC 144 SOUTHEAST PARKWAY, SUITE 200 FRANKLIN TN 37064 CONTACT: GREG GAMBLE, RLA EMAIL: greggamble209@gmail.com PHONE: (615) 975-5765

CIVIL ENGINEER:

BARGE CAUTHEN
6606 CHARLOTTE PIKE, SUITE 210
NASHVILLE, TENNESSEE 37209
CONTACT: JOHN GORE
EMAIL: jgore@bargecauthen.com
PHONE: (615) 356-9911

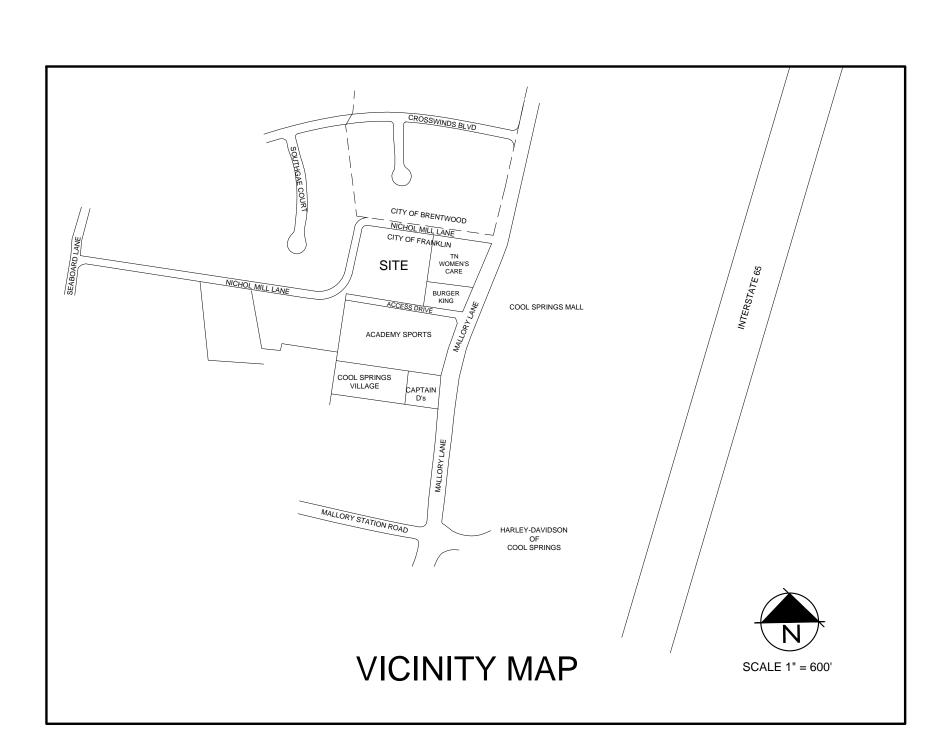
TRAFFIC ENGINEER

RPM TRANSPORTATION CONSULTANTS, LLC 1101 17TH AVENUE SOUTH NASHVILLE, TENNESSEE 37212 CONTACT: AMY L. BURCH, PE EMAIL: amyburch@rpmtraffic.com PHONE: O(615)370-8410 C(917)420-0696

<u>SURVEYO</u>

INITIAL POINT LAND SURVEYING, INC.
3324 CARL ROAD
FRANKLIN, TENNESSEE 37064
CONTACT: L. KEVIN MOREHEAD, RLS 2315
EMAIL: 615790he@bellsouth.net
PHONE: O (615) 790-4240 C (615)
615.548.5852

447 NICHOL MILL LANE LOTS 810 & 814, GALLERIA COMMERCIAL SUBDIVISION MAP 053 PARCELS 7.01, 117.24, 117.31, AND 117.32



14TH CIVIL DISTRICT OF WILLIAMSON COUNTY
CITY OF FRANKLIN, WILLIAMSON COUNTY, TENNESSEE



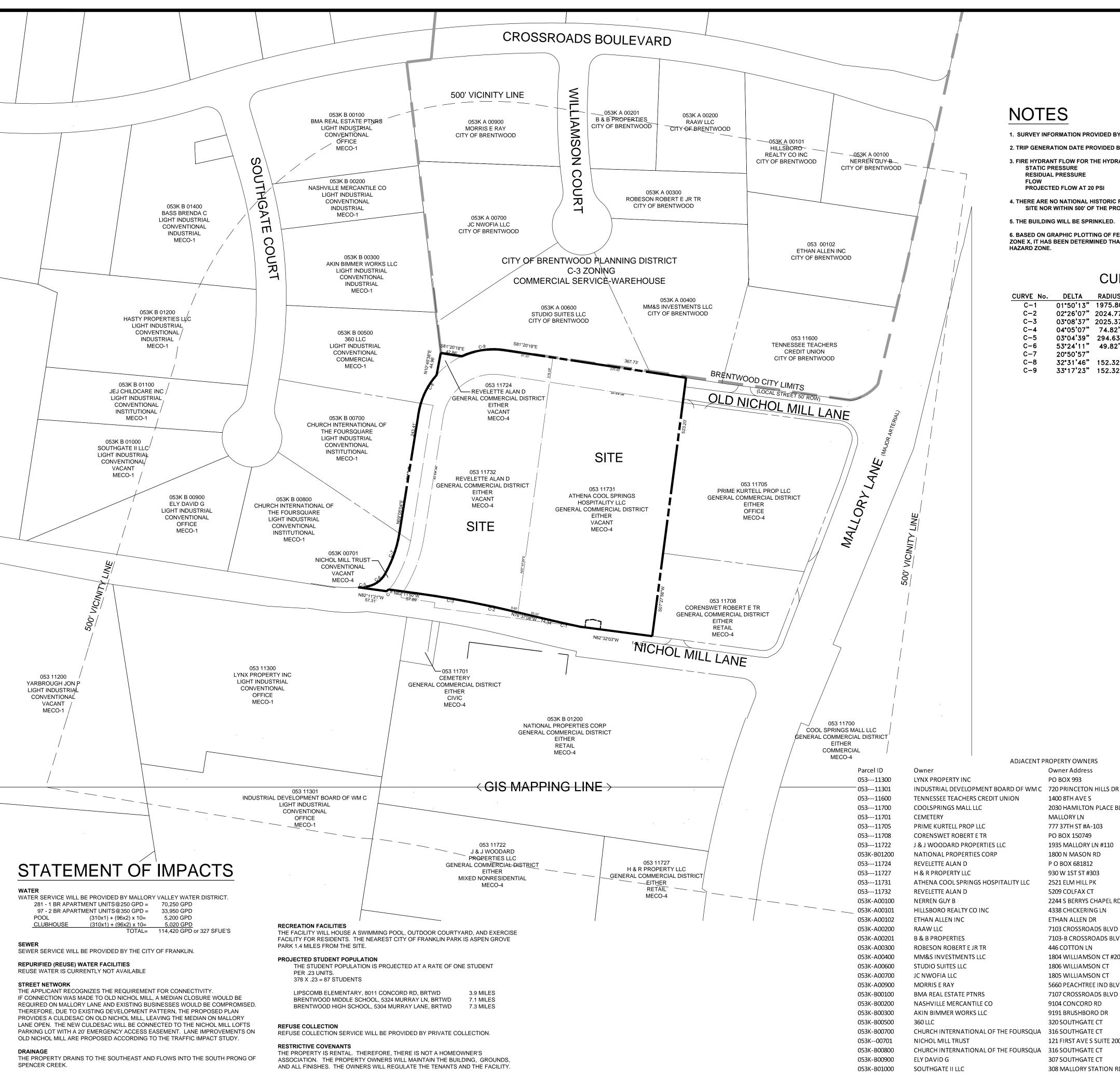
SHEET INDEX

C 0.0 COVER SHEET AND LOCATION MAP
C 1.0 BOUNDARY SURVEY
C 2.0 EXISTING CONDITIONS



COF #4563

MAY 12, 2014



NO THIRD PARTY MINERAL RIGHTS ARE ASSOCIATED WITH THIS PROPERTY.

FRANKLIN FIRE DEPT. MALLORY STATION #3, 370 MALLORY STATION RD -

3.6 MILE.S DRIVING DISTANCE

.81 MILES DRIVING DISTANCE

FRANKLIN POLICE DEPT. STATION, 900 COLUMBIA AVE. -

NOTES

- 1. SURVEY INFORMATION PROVIDED BY INITIAL POINT LAND SURVEYING, INC.
- 2. TRIP GENERATION DATE PROVIDED BY RPM TRANSPORTATION CONSULTANTS, LLC
- 3. FIRE HYDRANT FLOW FOR THE HYDRANT STATIC PRESSURE
- PROJECTED FLOW AT 20 PSI
- 4. THERE ARE NO NATIONAL HISTORIC REGISTER STRUCTURES OR SPACES ON THE

ZONE X, IT HAS BEEN DETERMINED THAT THE PARCEL DOES NOT LIE WITHIN A FLOOD

CURVE DATA

CURVE No.	DELTA	RADIUS	TANGENT	LENGTH	CHORD	BEARING
C-1	01*50'13"	1975.80	31.68'	63.35'	63.35	N77°32'15"V
C-2	02*26'07"	2024.77	43.04'	86.06	86.05	N77*50'12"V
C-3	03°08'37"	2025.37	55.57	111.12'	111.11	N80°37'33"V
C-4	04°05'07"	74.82	2.67'	5.33'	5.33'	S48°55'29"W
C-5	03°04'39"	294.63	7.91'	15.83	15.82'	N84°52'39"E
C-6	53°24'11"	49.82'	25.06'	46.44'	44.77'	N56°38'14"E
C-7	20*50'57"		44.55	88.12	87.63	N19*30'41"E
C-8	32°31'46"	152.32'	44.44'	86.48'	85.32'	N25°08'42"E
C-9	33°17'23"	152.32'	45.54	88.50'	87.26	N82°00'58"E

State ZIP

ΤX

TN

37024

37027

37203

37421 37067

32960

37215

37067

77377

37214

37027

37069

37215

37027

37027

37069

37027

37027

37027

37027

37064

37027

37027

37067

37027

37027

37027

37067

5-12-14

37027-8205

6811

37068-1812

BRENTWOOD TN

BRENTWOOD

NASHVILLE

FRANKLIN

VERO BEACH

NASHVILLE

FRANKLIN

FRANKLIN

FORT WORTH

BRENTWOOD

NASHVILLE

FRANKLIN

DANBURY

NASHVILLE

BRENTWOOD

FRANKLIN

FRANKLIN

FRANKLIN

FRANKLIN

KATY

2030 HAMILTON PLACE BLVD #500 CHATTANOOGA TN

110 PSI 106 PSI **RESIDUAL PRESSURE** 918 GPM

SITE NOR WITHIN 500' OF THE PROPERTY.

5. THE BUILDING WILL BE SPRINKLED.

Owner Address

1400 8TH AVE S

MALLORY LN

PO BOX 150749

777 37TH ST #A-103

1800 N MASON RD

P O BOX 681812

2521 ELM HILL PK

5209 COLFAX CT

4338 CHICKERING LN

ETHAN ALLEN DR

446 COTTON LN

2244 S BERRYS CHAPEL RD

7103 CROSSROADS BLVD

7103-B CROSSROADS BLVD

1804 WILLIAMSON CT #207

5660 PEACHTREE IND BLVD

121 FIRST AVE S SUITE 200

308 MALLORY STATION RD

7107 CROSSROADS BLVD

1806 WILLIAMSON CT

1805 WILLIAMSON CT

9104 CONCORD RD

9191 BRUSHBORO DR

320 SOUTHGATE CT

307 SOUTHGATE CT

315 SOUTHGATE CT

5209 COUNTRY CLUB DR

7115 CROSSROADS BLVD

308 MALLORY STATION RD

JEJ CHILDCARE INC

YARBROUGH JON P

BASS BRENDA C

HASTY PROPERTIES LLC

053K-B01100

053K-B01200

053K-B01400

053---11200

930 W 1ST ST #303

1935 MALLORY LN #110

PO BOX 993

6. BASED ON GRAPHIC PLOTTING OF FEMA FIRM MAP 47187C0204F; DATED 09-29-06;

CIT	\Box	$\Lambda T \Lambda$	CHAR
லப	-	AIA	CHAR

SUBDIVISION:

LOT NUMBER:

PROJECT NAME: NICHOL MILL LOFTS PROJECT NUMBER: GALLERIA COMMERCIAL COMPLEX SUBDIVISION 810. 814

ADDRESS: CITY: FRANKLIN, TN COUNTY: STATE: CIVIL DISTRICT: 8TH CIVIL DISTRICT

EXISTING ZONING: PROPOSED ZONING: CHARACTER AREA OVERLAY: APPLICABLE DEVELOPMENT STANDARD: TOTAL AC:

MAP, GROUP, PARCEL NUMBERS:

TOTAL SF:

ALLEN D & CANDACE REVELETTE 5209 COLFAX COURT BRENTWOOD, TN 37027 PO BOX 681812 FRANKLIN, TN 37068 615.838.2323

447 NICHOL MILL LANE

PARCELS 7.01, 117.24, 117.31, 117.32

GENERAL COMMERCIAL (GC)

WILLIAMSON

TENNESSEE

SD-R 58.8

MECO-4

269,493 SF

6.19 AC

CONVENTIONAL

ATHENA COOL SPRINGS HOSPITALITY 2521 ELM HILL PIKE NASHVILLE, TN 37214

615.479.0581 NICHOL MILL TRUST TOM SIDWELL 121 FIRST AVE S, SUITE 200 FRANKLIN, TN 37064

tsidwell@sidwell-barrett.com

GREG GAMBLE

PLANNER/LANDSCAPE ARCHITECT: ADDRESS

144 SOUTHEAST PARKWAY SUITE 200 FRANKLIN, TN 37064 OFFICE PHONE 615.975.5765 CONTACT GREG GAMBLE **EMAIL ADDRESS** GREGGAMBLE209@GMAIL.COM

BUILDING SETBACKS: BUILDING SQUARE FOOTAGE: **BUILDING UNITS:**

RESIDENTIAL DENSITY: **BUILDING HEIGHT:** LANDSCAPE SURFACE RATIO: MINIMUM LANDSCAPE SURFACE RATIO:

MINIMUM PARKING REQUIREMENT:

MAXIMUM PARKING LIMIT: EXISTING PARKING: PARKING PROVIDED:

TREE CANOPY EXISTING: TREE CANOPY PRESERVATION REQUIRED: TREE CANOPY PRESERVATION PROVIDED: PARKLAND (IF APPLICABLE):

NORTH 25'; SOUTH 28'; EAST 53'; WEST 70' 364 TOTAL

277 ONE-BEDROOM UNITS

87 TWO-BEDROOM UNITS 58.8 DUA

1.5 PER 1 BEDROOM 2.5 PER 2 BEDROOM 277 (1BR) x 1.5 SPACES = 416 87 (2 BR) x 2.5 SPACES = 218

TOTAL SPACES REQUIRED: 634

635 TOTAL SPACES 39 SURFACE SPACES 596 GARAGE SPACES

6,724 SF EXISTING (2.5% OF TOTAL SITE) 3,631 SF (54% OF EXISTING) 6,724 SF (100% OF EXISTING) FEE IN LIEU

DESIGN COLLABORATIV

DEVELOPMENT PLANNING AND

LANDSCAPE ARCHITECTURE

144 SOUTHEAST PARKWAY

greggamble209@gmail.com

FRANKLIN, TENNESSEE 37064

SUITE 230

GREG GAMBLE

615.975.5765

6-5-147 - 3 - 149 - 8 - 14

GCG Job No. 14007 MAY 12, 2014

10-2-14

SHEET

COF # 4653

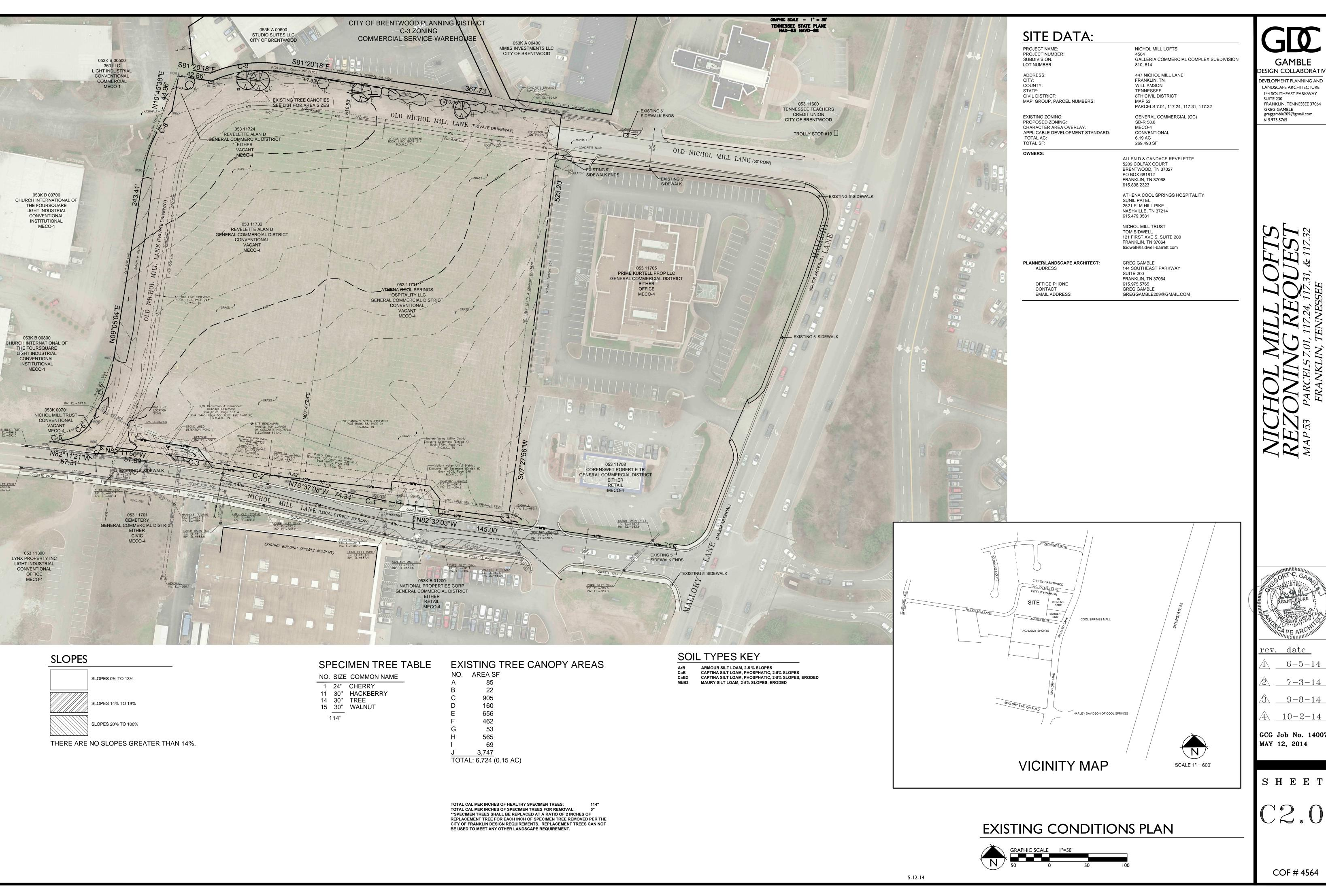
NICHOL MILL LANE

SITE

VICINITY MAP

BOUNDARY SURVEY

SCALE 1" = 600'



DEVELOPMENT PLANNING AND LANDSCAPE ARCHITECTURE 144 SOUTHEAST PARKWAY FRANKLIN, TENNESSEE 37064

GREG GAMBLE greggamble209@gmail.com

6 - 5 - 147-3-14

9-8-14<u>4</u> <u>10-2-14</u>

GCG Job No. 14007 MAY 12, 2014

SHEET

COF # 4564