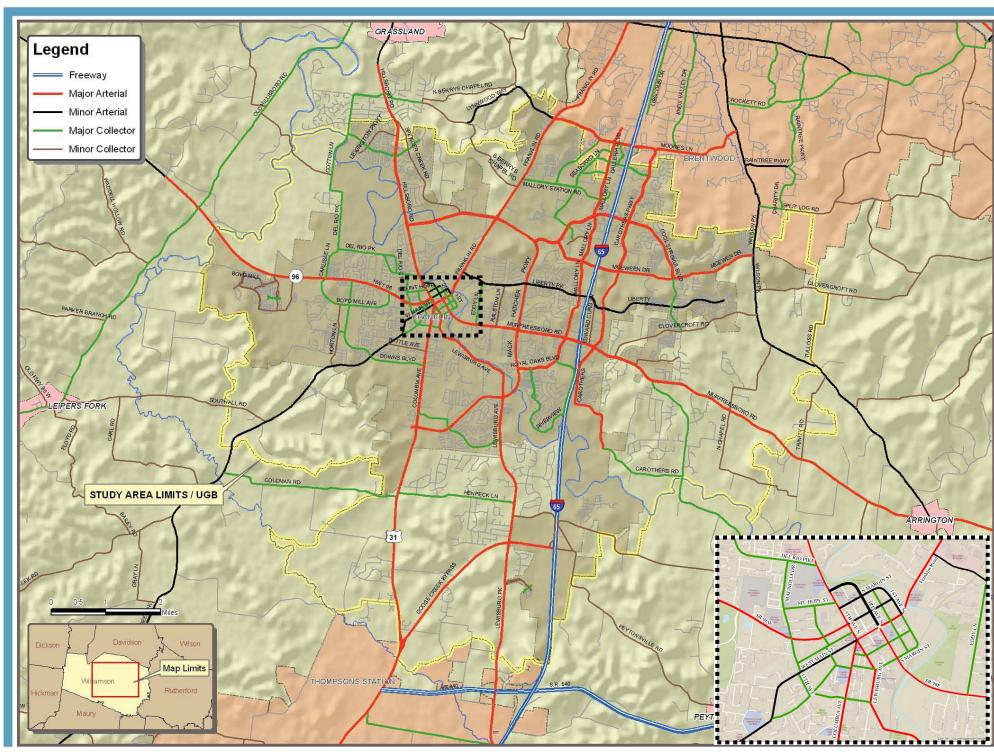
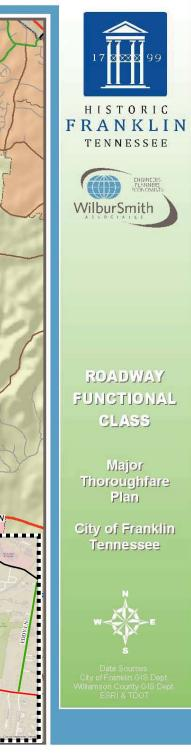


Exhibit 2.5 Existing Functionally Classified Roads





Attachment A RES 2014-0075 PG 1 of 7





CITY OF FRANKLIN Major Thoroughfare Plan

Project No.	State Route #	Functional Class	Roadway	From	То	Length (miles)	Project Description	City Limits	Cost Estimate
1	SR 106	Major Arterial	Hillsboro Road	SR 96 West	Mack Hatcher Parkway	1.1	Widen From 2/3 to 4 Lanes	Y	\$26,026,000
2		Major Arterial	McEwen Drive	Carothers Parkway	Cool Springs Boulevard	1.0	Widen From 2 to 4 Lanes	Y	\$14,247,000
2a		Major Arterial	McEwen Drive	Wilson Pike	Eastern City Limits	1.1	Widen From 2 to 4 Lanes	Y	\$12,400,000
3		Major Collector	South Carothers Road	Exist. 90-Degree Curve	Ladd Park Development	1.6	New 4 Lane Road	Y	\$15,267,885
4		Major Collector	South Carothers Road	Ladd Park Development	Long Lane	0.9	New 4 Lane Road	Y	\$8,588,185
5		Major Collector	South Carothers Road	Long Lane	Peytonsville Road extension	0.4	New 4 Lane Road	N	\$3,816,971
6	SR 96	Minor Arterial	3rd Avenue North	5th Avenue North	North Margin Street	0.2	New 2 Lane Road	Y	\$3,960,000
7		Major Arterial	McEwen Drive	Cool Springs Boulevard	Wilson Pike	2.5	Widen From 2 to 4 Lanes	Y	\$17,792,000
*8		Freeway	I-65	N/A	N/A	N/A	Reconstruct Peytonsville Road interchange	Y	\$25,108,000
9		Freeway	I-65	SR 840	SR 96	6.0	Widen From 4 to 8 Lanes	Both	\$94,560,000
10	SR 397	Major Arterial	Mack Hatcher Parkway	SR 96 West	Hillsboro Road	3.0	New 4 Lane Road	Y	\$92,000,000
11	SR 397	Major Arterial	Mack Hatcher Parkway	Columbia Pike	SR 96	3.0	Widen From 2 to 4 Lanes	Y	\$24,958,000
12	SR 397	Major Arterial	Mack Hatcher Parkway	Franklin Road	SR 96	2.7	Widen From 2 to 4 Lanes	Y	\$27,603,000
13	SR 6	Major Arterial	Franklin Road	Mack Hatcher Parkway	Moores Lane	2.1	Widen From 2 to 4 Lanes	Y	\$19,300,000
14	SR 106	Major Arterial	Lewisburg Pike	Holly Hill Drive	Mack Hatcher Parkway	1.8	Widen From 2 to 4 Lanes	Y	\$18,402,000
15	SR 6	Major Arterial	Columbia Avenue (US 31)	Mack Hatcher Parkway	Downs Boulevard	1.4	Widen From 3 to 5 Lanes	Y	\$15,043,000
16	SR 106	Major Arterial	Lewisburg Pike	Old Peytonsville Road	Holly Hill Drive	1.0	Widen From 2 to 4 Lanes	N	\$10,223,000
17	SR 106	Major Arterial	Lewisburg Pike	Goose Creek Bypass	Old Peytonsville Road	0.5	Widen From 2 to 4 Lanes	Y	\$7,192,000
18	SR 96	Major Arterial	SR 96	East of Arno Road	Wilson Pike	6.0	Widen From 2 to 4 Lanes	N	\$57,255,000
19		Major Collector	Boyd Mill Avenue	Franklin Green Parkway	Downs Boulevard	0.3	Improve Existing Lanes	Y	\$1,465,000
20		Minor Collector	I-65 Underpass	Long Lane	Old Peytonsville Road	1.0	New 2 Lane Road	Y	\$3,200,000
21		Major Collector	Eddy Lane	Liberty Pike	Murfreesboro Road	0.7	Widen From 2 to 3 Lanes	Y	\$3,333,750
22	SR 248	Major Arterial	Goose Creek Bypass	Lewisburg Pike	East of I-65	0.8	Widen From 2 to 4 Lanes	Y	\$6,111,000
23		Minor Collector	Long Lane	Long Lane	Peytonsville Road	0.2	New 2 Lane Road	Y	\$1,415,000
24		Minor Collector	Pratt Lane Connector	Peytonsville Road, east of I- 65 interchange	Southern UGB	1.3	New 3 Lane Road	Y	\$9,225,000
								Total	\$518,491,791

Table 4.1 Proposed Projects – Short Range Projects

*Interchanges are not modeled for v/c ratio or LOS



Attachment A RES 2014-0075 PG 2 of 7



CITY OF FRANKLIN Major Thoroughfare Plan

Table 4.1 Proposed Projects – Mid Range Projects

Project No.	State Route #	Functional Class	Roadway	From	То	Length (miles)	Project Description	City Limits	Cost Estimate	
25	SR 96	Major Arterial	SR 96 West	Mack Hatcher Parkway	7th Avenue North	2.6	Widen From 2 to 4 Lanes	Y	\$21,630,000	
26	SR 96	Major Arterial	SR 96 West	SR 46	Mack Hatcher Parkway	1.8	Widen From 2 to 4 Lanes	Both	\$13,749,000	
27		Minor Arterial	Liberty Pike	Franklin Road	Mack Hatcher Parkway	1.2	Widen From 3 to 4 Lanes	Y	\$5,951,956	
28		Minor Arterial	Liberty Pike	Mack Hatcher Parkway	Mallory Lane	1.0	Widen From 3 to 4 Lanes	Y	\$4,959,972	
29		Major Arterial	Carothers Parkway	Cool Springs Boulevard	Mayfield Drive	0.7	Widen From 4 to 6 Lanes	Y	\$8,110,000	
30		Major Collector	Mallory Station Road	Franklin Road	Seaboard Lane	1.0	Widen From 3 to 4 Lanes	Y	\$4,763,000	
31		Major Collector	S. Berry's Chapel & Mallory Station	S. Berry's Chapel & Mallory Station	Franklin Road	0.4	Realign intersection at Franklin Road	Y	\$2,857,275	
32	SR 6	Major Arterial	Columbia Avenue (US 31)	Downs Boulevard	Fowlkes Street	0.7	Widen From 2 to 3 Lanes	Y	\$3,334,000	
33		Major Arterial	North Royal Oaks Blvd.	Liberty Pike	Lakeview Drive	0.5	Widen From 2 to 4 Lanes	Y	\$6,200,000	
34	SR 252	Major Arterial	Wilson Pike	Split Log Road	Maple Lane	4.0	Widen From 2 to 3 Lanes	Both	\$30,553,000	
35	SR 246	Minor Arterial	Carters Creek Pike	North of Coleman Road	Downs Boulevard	3.3	Widen From 2 to 3 Lanes	Both	\$14,734,000	
36	SR 246	Minor Arterial	West Main Street	Downs Boulevard	Natchez Street	0.7	Widen From 2 to 3 Lanes	Y	\$4,287,150	
37		Major Arterial	Mallory Lane	Liberty Pike	Moores Lane	2.4	Widen From 4 to 6 Lanes	Y	\$27,805,000	
38		Major Collector	Arno Road	South Carothers Road	SR 96	2.1	Widen From 2 to 3 Lanes	N	\$10,001,000	
39	SR 6	Major Arterial	Franklin Road	Harpeth Industrial Court	Mack Hatcher Parkway	0.9	Widen From 2 to 3 Lanes	Y	\$12,900,000	
40		Freeway	I-65	SR 96	Moores Lane	3.7	Widen From 8 to 10 Lanes	Y	\$64,345,000	
41		Major Collector	Del Rio Pike	Carlisle Lane	Poplar Grove School	0.7	Improve Existing Lanes	Y	\$2,857,000	
42		Minor Collector	Del Rio Pike	Old Hillsboro Road	Cotton Lane	1.9	Improve Existing Lanes	N	\$7,755,000	
43		Major Collector	Cotton Lane	Del Rio Pike	Fieldstone Parkway	0.8	Improve Existing Lanes	Both	\$3,810,000	
44		Minor Arterial	Liberty Pike	Terminus of Existing Liberty Pike	Wilson Pike	0.8	New 2 Lane Road	N	\$4,185,000	
45		Minor Collector	Peytonsville Road	Southeastern Urban Growth Boundary	Long Lane	0.8	Improve Existing Lanes	Y	\$3,265,200	
46		Major Collector	General George Patton Drive	Moores Lane	Mallory Station Road	1.2	Improve Existing Lanes	Both	\$6,857,000	
47		Major Arterial	South Carothers Road	Franklin Commons	Exist. 90-Degree Curve	0.9	Widen From 2 and 3 Lanes to 4 Lanes	Y	\$7,345,000	
48		Major Arterial	Cool Springs Boulevard	Mack Hatcher Parkway	Carothers Parkway	2.0	Widen From 4 to 6 Lanes	Y	\$22,776,000	
49	SR 96	Major Arterial	SR 96	Eddy Lane	Mack Hatcher Parkway	0.8	Widen From 2 and 3 Lanes to 4 Lanes	Y	\$6,655,000	
50		Minor Collector	Peytonsville Road	Terminus of Existing Peytonsville Road	Long Lane	0.9	New 2 Lane Road	N	\$4,875,000	
51		Minor Arterial	1st Avenue North	North Margin Street	Bridge Street	0.2	New 2 Lane Road	Y	\$1,225,000	
52		Minor Collector	Market Street	Clovercroft Road	Murfreesboro Rd	1.5	New 2 Lane Road	Both	\$7,550,000	
								Total	\$307,785,553	



Attachment A RES 2014-0075 PG 3 of 7



CITY OF FRANKLIN Major Thoroughfare Plan

APPENDIX C – ROADWAY INVENTORY

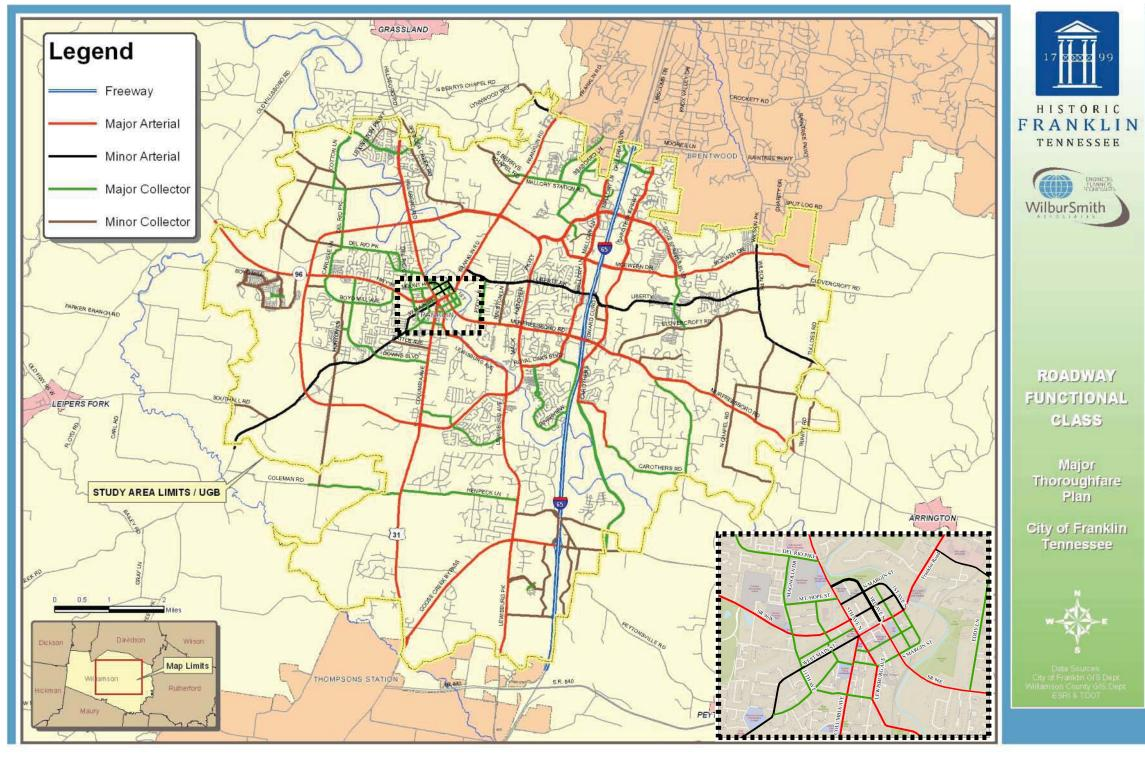
Road	From	То	Functional	No. of	Pavement	Left Shoulder	Right Shoulder	Left	Right	Left Sidewalk	Right Sidewalk
Nudu	FIOIN	10	Classification	Lanes	Width (ft)	Width (ft)	Width (ft)	Ditch/C&G/Curb	Ditch/C&G/Curb	(Y/N)	(Y/N)
1st Ave. S.	S. Margin Street	Church Street	Major Collector	2	22	0	0	Curb	Ditch	Y	N
1st Ave. S.	Church Street	E. Main Street	Major Collector	2	22	0	0	C&G	C&G	Ý	Y
1st Ave. N.	East Main Street	Bridge Street	Minor Arterial	2	22	4	8	Curb	Ditch	Ý	N
2nd Ave.	S. Margin Street	N. Margin Street	Major Collector	2	24	5	0	C&G	C&G	Y	Y
3rd Ave. N.	E. Main Street	N. Margin Street	Minor Arterial	2	24	9	9	Curb	Curb	Ý	Ý
3rd Ave. S.	S. Margin Street	E. Main Street	Major Arterial	2	24	9	9	C&G	C&G	Y	Y
4th Ave.	Hillsboro Road	S. Margin Street	Major Collector	2	27	0	0	Ditch	Ditch	N	N
5th Ave. S.	S. Margin Street	Main Street	Major Arterial	2	24	3	3	C&G	C&G	Y	Y
5th Ave. N.	Main Street	Bridge Street	Major Arterial	2	24	7	7	C&G	C&G	Ý	Ý
5th Ave. N.	Bridge Street	4th Ave. N.	Major Arterial	4	48	1	1	Ditch	Ditch	N	N
9th Ave. S.	Columbia Ave.	W. Main Street	Major Collector	2	22	0	0	C&G	C&G	Y	Y
9th Ave. N.	W. Main Street	Fair Street	Major Collector	2	22	0	0	C&G	C&G	 N	Y
9th Ave. N.	Fair Street	Green Street	Major Collector	2	22	0	0	Ditch	Ditch	N	N
9th Ave. N.	Green Street	Mount Hope Road	Major Collector	2	22	0	0	Curb	Curb	Y	Y
11th Ave. N.	W. Main Street	Boyd Mill Ave.	Major Collector	2	21	0	0	Curb	Curb	Y	Y
11th Ave. N.	Boyd Mill Ave.	Mount Hope Road	Major Collector	2	24	0	0	C&G	C&G	Y	N
11th Ave. S.	Natchez Street	W. Main Street	Major Collector	2	18	0	0	Ditch	Curb	N	Y
Acadia Ave.	Championship Blvd.	Jewel Ave.	Minor Collector	2	24	0	0	Ditch	Ditch	N	N
Addison Ave.	Stonewater	Prospect Ave.	Minor Collector	2	24	0	0	C&G	C&G	Y	Y
Audison Ave.	Hwy. 96 (Murfreesboro			2	27	0	0	040	000	1	I
Arno Road	Rd.)	S. Carothers Road	Major Collector	2	18	3	3	Ditch	Ditch	Ν	Ν
Aspen Grove Drive	Seaboard Lane	Jordan Road	Major Collector	3	36	0	0	C&G	C&G	Y	Y
Bakers Bridge Ave.	Seaboard Lane	Mallory Lane	Major Collector	3	36	0	0	Curb	Curb	N	Ν
Bakers Bridge Ave.	Mallory Lane	Galleria Blvd.	Major Collector	5	60	0	0	C&G	C&G	Y	Y
Bakers Bridge Ave.	Galleria Blvd.	Carothers Pkwy.	Major Collector	4	48	0	0	C&G	C&G	Y	Y
Bakers Bridge Ave.	Carothers Pkwy.	Eastern Terminus	Major Collector	3	36	3	3	C&G	C&G	Y	Y
Battle Ave.	W. Main Street	Columbia Ave.	Minor Collector	2	23	0	0	Ditch	Ditch	N	Y
	Hwy. 96 (Murfreesboro										
Boyd Mill Ave.	Rd.)	Downs Blvd.	Major Collector	2	22	0	0	Ditch	Ditch	Ν	Ν
		Hwy. 96 (Murfreesboro					Ŭ	Biton	Biton		
Boyd Mill Ave.	Downs Blvd.	Rd.)	Major Collector	2	24	3	3	C&G	C&G	Y	Y
Bridge Street	Hillsboro Road	3rd Ave. N.	Minor Arterial	2	28	0	0	Curb	Curb	Y	Ý
Bridge Street	3rd Ave. N.	1st Ave. N.	Minor Arterial	2	28	0	0	Curb	Ditch	Y	N.
	Hwy. 96 (Murfreesboro				20			Guib	Biton	•	
Carlisle Lane	Rd.)	Del Rio Pike	Major Collector	2	19	0	0	Ditch	Ditch	Ν	Ν
Carothers Pkwy.	Murfreesboro Road	Moores Lane	Major Arterial	4	48	0	0	C&G	C&G	Y	Y
	Hwy. 96 (Murfreesboro										
Carothers Pkwy	Rd.)	Franklin Commons	Major Arterial	4	48	0	0	C&G	C&G	Y	Y
Carothers Pkwy	Franklin Commons	90 deg. curve	Major Arterial	3	36	0	0	C&G	C&G	Y	N
Carothers Pkwy	90 deg. curve	Arno Rd.	Major Collector	2	20	0	0	Ditch	Ditch	N	N
Carters Creek Pike	Southern UGB	stream	Minor Arterial	2	22	5	5	Ditch	Ditch	Ν	Ν



Attachment A RES 2014-0075 PG 4 of 7



APPENDIX F – EXISTING AND PROPOSED FUNCTIONALLY CLASSIFIED ROADS



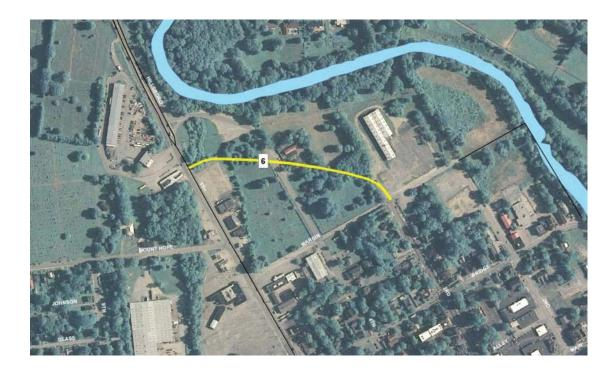


Attachment A RES 2014-0075 PG 5 of 7





PROJECT NUMBER: 6 PROJECT DESCRIPTION Road: 3rd Avenue North Termini: 5th Avenue North to North Margin Street Length: 0.2 miles Improvement: New 2 lane road Functional Class: Minor Arterial 2008 LOS: N/A 2035 LOS (E+C): N/A 2035 LOS (E+C+I): A Priority: Short Term ESTIMATED COST: \$4,000,000

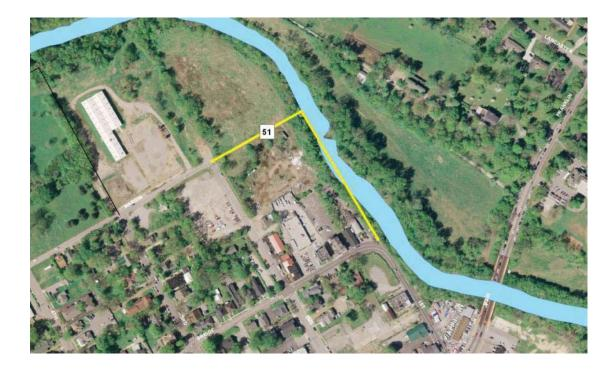


CITY OF FRANKLIN



Attachment A RES 2014-0075 PG 7 of 7

PROJECT NUMBER: 51
PROJECT DESCRIPTION
Road: 1st Avenue North
Termini: North Margin Street to Bridge Street
Length: 0.2 miles
Improvement: New 2 lane road
Functional Class: Minor Arterial
2008 LOS: N/A
2035 LOS (E+C): N/A
2035 LOS (E+C+I): C
Priority: Mid Term
ESTIMATED COST: \$1,200,000



CITY OF FRANKLIN